
BARIADI HIGH SCHOOL Geography Department

Photograph Interpretation

SAMPLE QUESTIONS

2020

Pius



- a) With two reasons what is the type of photograph shown above?
- b) What is the activity shown in the photograph?
- c) What are the threeimportance of those activities?
- d) That place is importance for other sectors what are those?
- e) Give any three problems that may face such place.



- a) With strong two reasons what is the type of photograph shown above?
- b) What is the activity done by those people?
- c) Apart from agricultural sector what are the other sectors can be improved by that product?
- d) What are the conditions necessary for the growing those product?
- E) In Tanzania in which regions are famous in producing that Shown above?



- a) With two reasons what is the type of photograph shown above?
- b) Briefly explain the types of settlement that can found in above place.
- c) What is the function of that place?
- d) What are the two environmental problems that can be arise in that place?
- e) There are several reasons which make that place to be like it are what those reasons? Give any three.



- a) With the reasons what is the type of photograph shown above?
- b) What is the function of that place?
- c) Give three challenges and three remedies for above animals.
- d) In your opinion there are any reasons to protect such animals? If there give any four reasons and if not give the same.
- e) In Tanzania where you can find the place like that?



- a) With reasons what are the type of photograph shown above?
- b) Do you think at what time that photograph was taken why?
- c) Whatis the importance's of such place above?
- d) Mention any four problems may be faces such place? Give any three.
- e) What are the steps must be done to improve such place?



- a) Withtwo reasons suggest the type of photograph shown above.
- b) What is shown in the picture?
- c) What is the main function of that feature shown in photograph?
- d) Apart the main function you mention above, there are other functions on this place mention them.
- e) Give any thee challenges which may face above place.



- a) With two reasons what is the type of photograph shown above?
- b) What is the activity done in the photograph?
- c) Briefly explain three challenges facing that activity in the photograph above.
- d) How the above activity can be improved?
- e) In Tanzania where does that activity is dominant?



- a) With three reasons what is the type of photograph shown above?
- c) What is the activity done in the photograph?
- c) Does that activity is safe for environment? Why?
- d) What are three challenges facing the above activity?
- e) In Tanzania where you can find such activity done?




- a) With three reasons what is the type of photograph shown above?
- b) What is the type of transport shown above?
- c) Briefly explain the challenges facing that transport system for African countries like Tanzania.
- d) What are the products that can transported in such a way?
- e) What are the advantages of this way of transport?



- a) With two reasons what is the type of photograph shown above?
- b) What is the activity done in the photograph above?
- c) What are the three advantages and three dis advantages of that activity?
- d) What are the steps can be done to make that activity good and safe?
- e) In Tanzania where such activity is dominant?



- a) With two reasons what is the type of photograph shown above?
- b) What is the activity done on the above photograph?
- c) What are the three advantages and three dis advantages of the activity above?
- d) Apart from the accident what is the other main problem may face such type of activity?
- e) What is the step must be taken to alleviate that problem in (d) above



- a) In which stage of that physical feature is?
- b) Briefly explain any three features can be formed at that stage.
- c) What are the three challenges facing that physical feature shown above?
- d) In Tanzania that physical feature can be found in many regions, mentionsat least three.
- d) What are the uses of the above Physical feature?



- a) With two reasons what is the type of photograph shown above?
- b) What is the physical feature shown in the photograph?
- c) How it is formed?
- d) What is the agent for the formation the above feature?
- e) What is the three importance of the above feature?



- a) With two reasons what is the type of photograph shown above?
- b) What is the feature shown in the photograph above?
- c) Briefly explain the action happen to form that feature.
- d) In which area where by the above feature is dominant?
- e) Why does that feature become thin at the base and wider at the top?



- a) What is the feature shown in above photograph?
- b) What are the types of rocks can be found on that area?
- c) Apart from the feature shown in the photograph what is the other three features can be found in this place
- d) In Tanzania where you can find such place?
- d) What is the importance of that place?



- a) With two reasons what is the type of photograph shown above?
- b) What is the physical feature found in the above photograph?
- c) How does that feature formed?
- d) What is the importance of that area in economic development?
- e) How does the sand reach there?



- a) With two reasons what is the type of photograph shown above?
- b) What is the feature found on the photograph above?
- c) Briefly explain how it is formed?
- d) What is the importance of such feature above?
- e) What should happen at the time of high tides?




- a) How does that lanform appear as it is?
- b) Name any hthee physical features can be found at that plce.
- c) What is the economic importace of that place?
- d) Where you can find such place in the continent?
- e) How does that area can be reback as it was before?



- a) With two reasons what is the type of photograph shown above?
- b) What is the activity shown in the photograph?
- c) What are the problems caused by such activity?
- d) Briefly explain three importance of such activity.
- e) Does Tanzania is ready to take off such activity? Give three reasons for your answer?



- a) What is the importance of that sector in developing countries like Tanzania?
- b) What is the four challenges facing that sector?
- c) Mention the three steps that can improve such sector?
- d) Briefly explain three environmental problems that can cause by that sector above.
- e) Does Tanzania is ready to take off with that sector? Give any three reasons for your answer.



- a) What is the action that can cause the above land form?
- b) Name three features can be formed at that area?
- c) What is the three importance of that place?
- d) Why the white appearance is dis appear?
- e) At which latitude this place can be found?



- a) With two reasons what is the type of photograph shown above?
- b) What is the activity going on in the photograph?
- c) What is the impact of such activity (b) above?
- d) What is the alternative which can replace the activity above?
- e) How cans that place can be back as it was before?



- a) With two reasons what is the type of photograph shown above?
- b) What you can see in the photograph?
- c) What is the condition for the growing of what you can see?
- d) Give out any three uses of that product above.
- e) In Tanzania in which three (3) regions is the father of that product?



- a) With two reasons what is the type of photograph shown above?
- b) What is the activity shown in the photograph?
- c) What are the three advantages and three dis advantages of such activity above?
- d) Does the process can bring development? Give reasons for your answer.
- e) How is that activity can be improved.



- a) With two reasons what is the type of photograph shown above?
- b) In which scale that activity is.
- c) What are the three advantages and three dis advantages of this scale?
- d) Mention any three crops can be grown in such scale type.
- e) What are the three economic importance of that activity?
- f) Outline Sit measures to be taken so as the activity above to be termed as NationalBackbone of Economy



- a) With two reasons what is the type of photograph shown above?
- b) What is the instrument above used for?
- c) Name any other four sources can produce the same as the above do?
- d) What are the three challenges that facing the African countries for the product produced above?
- e) This is environmental safe compare with others? Give any two reasons.



- (a) With three reasons what is the type of photograph shown above?
- (b) What is the activity shown above?
- (c) Briefly explain the three challenges that May facing that standard system of activity for African countries like Tanzania.
- (d) How those challenges (c) above can be improved?
- (e) What are the four advantages of those above for the socio-economy of a country?



- (a) With three reasons what is the type of photograph shown above?
- (b) What is the activity shown in the photograph?
- (c) Apart from the mutual relation among the countries what are the other three importance of the above activity?
- (d) Mention **any three** challenges that may face the above activity and suggest the possible solutions.
- (e) In Tanzania where does that activity is in truck?



- (a) With three reasons what is the type of photograph shown above?
- (b) How the feature formed?
- (c) The feature has several economic importance. Mention any three of that importance.
- (d) What are the three challenges facing the above feature.
- e) Suggest the possible solution for the (c) above.



- a) With two reasons what is the type of photograph shown above?
- (b) What is the type of vegetation found I the photograph?
- c) What is the adaptation for the above vegetation?
- (d) What is the economic importance for the above vegetation?
- e) How can you solve the challenges facing the above vegetation?



- (a) With three reasons what is the type of photograph shown above?
- (b) What is the condition facing the above place?
- (c) What is Three effects of the condition for the socio economy of the country?
- (d) How the human being can result the above situation?
- (e) Suggest the possible way to overcome the situation above



- a) With two reasons what is the type of photograph shown.
- b) What is the activity take place in above photograph?
- c) What is the effect of that activity for environment and community? Gives any three.
- d) How does that effect can overcome?
- e) Where does that activity is common?



- a) With the reasons what type of photograph shown above?
- b) What is condition necessary for the growth for the above?
- c) The above crop face the various challenges mention any three and How it can be improved?
- d) In Tanzania In which regions are the main producers for the above crops.
- e) Mention any two uses of the above crop.



- a) With the reasons what type of photograph shown above?
- b) What is the condition necessary for the growing of the vegetation above?
- c) What is the scale of the production for the product? Give a reason.
- d) The above product has any economic importance? If yes mention any three.
- e) In Tanzania in which regions are the main producer for the above.



- a) What is the product above?
- b) Where it is produced in African country?
- c) What are the main uses for the above product?
- d) Do you think there are any challenges facing the above products? If yes mention any three.
- e) Mention three importance of the above product For the national development.



- a) What is the above crop?
- b) What is the physical requirement for the growth of this crop?
- c) In Tanzania in which regions are the main producer for the above crop?
- d) What is the main use for the product above?
- e) What is the scale of production of the above product? Give two reasons.